


Big Creek Watershed Planning Partnership, October 2012 Kirby Date, AICP, Cleveland State University

Ohio Watershed Impacts of Development

- Remove natural vegetation
- Alter soil structure (compaction, removal)
- Modify channels
- Increase impervious surfaces (structures, compaction)




Ohigesults: Watershed Degradation




- Increased stormwater rates and volumes
- Increased erosion, sediment transport and deposition
- Increased pollutants
- Significant costs to communities and property owners

Ohio Linking Land Use and Ohio's Waters



Best Local Land Use Practices



balancedgrowth.ohio.gov

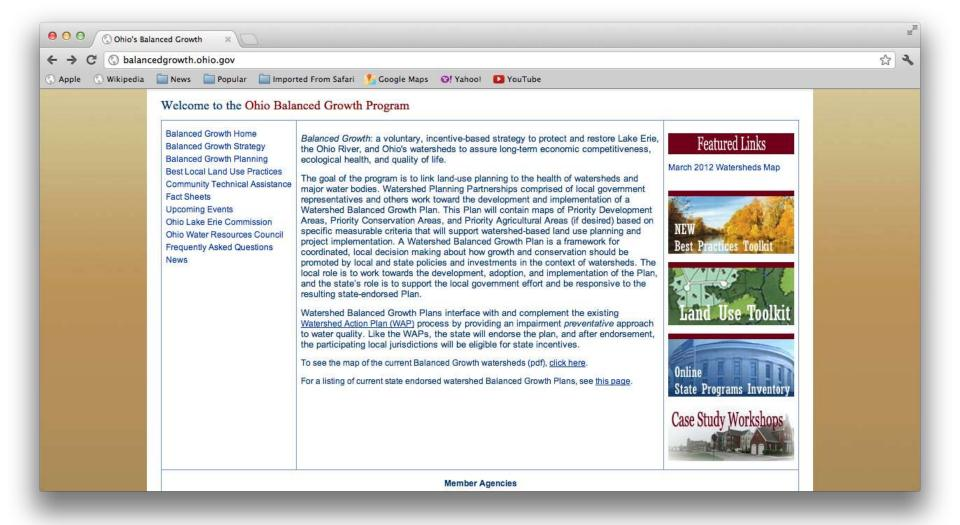
Our Local Government Decisions Make a Difference!

- Location of development for minimum impact
- Management and control of storm water and erosion
- Protection of stream, floodplain and wetland areas so they can do their job as storm water infrastructure
- Protection of property through stormwater and floodplain management
- Enhancement of quality of life and our "great place"

Ohio Best Local Land Use Practices

- Comprehensive Planning
- Compact Development
- Conservation Development
- Storm Water Management
- Stream, Wetland and Floodplain Protection
- Natural Areas Establishment
- Source Water Protection

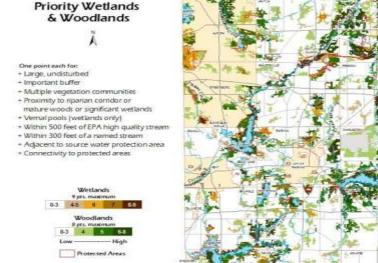
- Woodland Protection
- Steep Slope Protection
- Transfer of Development Rights
- Agricultural Land
 Protection
- Brownfields
 Redevelopment
- Historic Protection
- Scenic Protection
- Access Management



balancedgrowth.ohio.gov

Comprehensive Planning

- "The real estate market consistently demonstrates that many people are willing to pay a larger amount for property located close to parks and open space areas than for a home that does not offer this amenity." (Crompton, 2004)
- "57% select the smart growth community and 43% select the sprawl community..."(the 2011 Community, 2011)
- "While the majority of Americans prioritize space and privacy, a lengthy commute can sway them to consider smaller houses and lots."(*The 2011 community, 2011*)



Ohio Comprehensive Planning: the Key to Balance

- Sets development and conservation goals in an organized fashion allows a "big picture" view
- Plans for long-term financial stability
- Resolves tradeoffs up-front
- Provides for future logical, consistent decision making
- Legal stability: logical justification of decisions
- Provides opportunity for alignment with Balanced Growth planning
- Sets a framework for implementation



Compact Development

 "Rational use of more compact development patterns promise savings...11.8% road building costs...6% sewer and water costs...3.7% annual operations" (Muro and Puentes, 2004)



Ohio Compact Development

- Applies to development or redevelopment
- Residential, commercial or mixed use
- Strong neighborhood design
- Pedestrian walkability
- Range of housing choices
- Range of transportation choices







balancedgrowth.ohio.gov



balancedgrowth.ohio.gov




balancedgrowth.ohio.gov



Cottage Development

- Applies to small sites, 1-5 acres
- Focus on small homes, 1000 sf
- Good design,
- Central greenspace, room for storm water LID
- One parcel or separate parcels
- Infill or redevelopment
- Kansas City, northwest US



Ohio Balanced Growth

balancedgrowth.ohio.gov

Ohio Storm Water Management – Erosion/Sediment Control – Low Impact Development



• "The improved water quality and reduced flood risk from green infrastructure development yields an economic benefit of \$6,900 to \$9,700 increase in value per acre for residential properties." (*Buckley, 2011*)

balancedgrowth.ohio.gov

Ohio Reducing Storm Water Impacts through Site Design

Conserve natural features

Minimize impervious surfaces

Infiltrate, evapotranspirate and slow down runoff

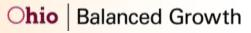
Treat stormwater close to the source

Use pervious areas for more effective stormwater treatment

Achieve a marketable, cost-effective product



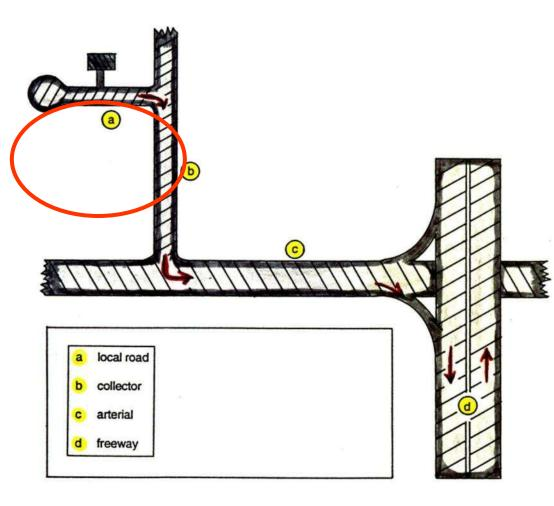
Source: J. Zielinski, Center for Watershed Protection





Streets

- Design residential streets for minimum pavement width needed to:
- support travel lanes
- on-street parking
- emergency, maintenance, & service vehicle access
- based on traffic volume



Source: J. Zielinski, Center for Watershed Protection

Ohio Stormwater Treatment within the ROW





balancedgrowth.ohio.gov



- Reduce number of parking stalls
- Reduce parking lot
 imperviousness
- Provide stormwater treatment within landscaped areas



Source: J. Zielinski, Center for Watershed Protection



Ohio Reduce Imperviousness



balancedgrowth.ohio.gov

Ohio Rainwater Harvesting

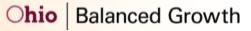




Annapolis, MD

Source: J. Zielinski, Center for Watershed Protection





Ohio Rainwater Interception

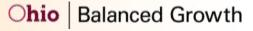






Source: J. Zielinski, Center for Watershed Protection

balancedgrowth.ohio.gov



Ohio Biofiltration

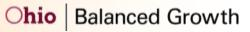






Source: J. Zielinski, Center for Watershed Protection

balancedgrowth.ohio.gov



Stream, Floodplain, and Wetland Protection

- "If watersheds were comprised of 5-10% wetlands, they could provide a 50% reduction in peak flood period compared to watersheds without wetlands." (White & Fennessy, 2005)
- "Stream and floodplain protection is the most cost-effective means of minimizing flood damage and controlling erosion" (Chagrin River Watershed Partners, 2006)





How does it work?

- Banks, vegetation and floodplain absorb flow and release slowly
- Vegetation slows flow, filters and settles pollutants and sediments
- 49 communities and 4 counties have adopted setback regulations in NE Ohio



Source: ODNR

Ohio Stream Restoration

 Many urban streams no longer have natural function



Impacts to Stream Corridor

✓Threatens structures✓Costly to repair

Chagrin River Watershed Partners

Ohio



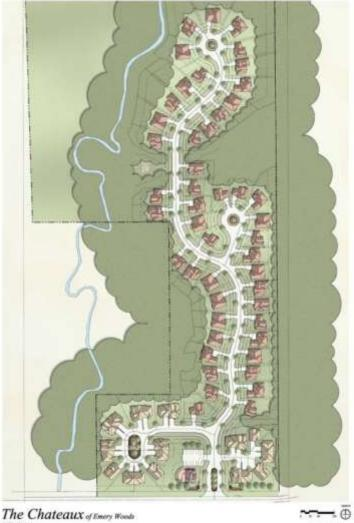
RIPARIAN CORRIDOR DO NOT DISTURB



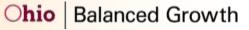
Chagrin River Watershed Partners

Ohio Flexible Development

 "Lots in conservation developments sell at a premium, are less expensive to build, and sell more quickly than lots in conventional subdivisions. Developed lots in conservation developments carry additional value ranging from 12-16% per acre over lots in conventional subdivisions." (Mohamed, 2006)



The Chateaux of Emory Woods SITE PLAN IMERY WOODS LLC WARRENAMILE HEIGHTS, OH

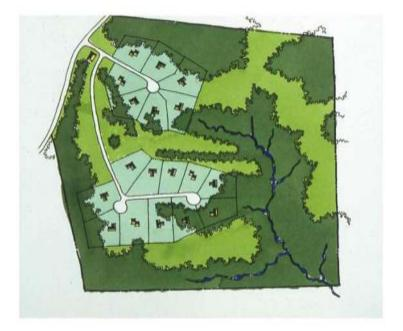


balancedgrowth.ohio.gov

Chio Flexible Development, Conservation Development, PUD, PRD

- A planned unit development with special standards for preserving resources
- Residential, commercial, institutional or mixed use
- Usually an option, with incentives
- Concentrates permitted development capacity on the site, while conserving the rest in open space



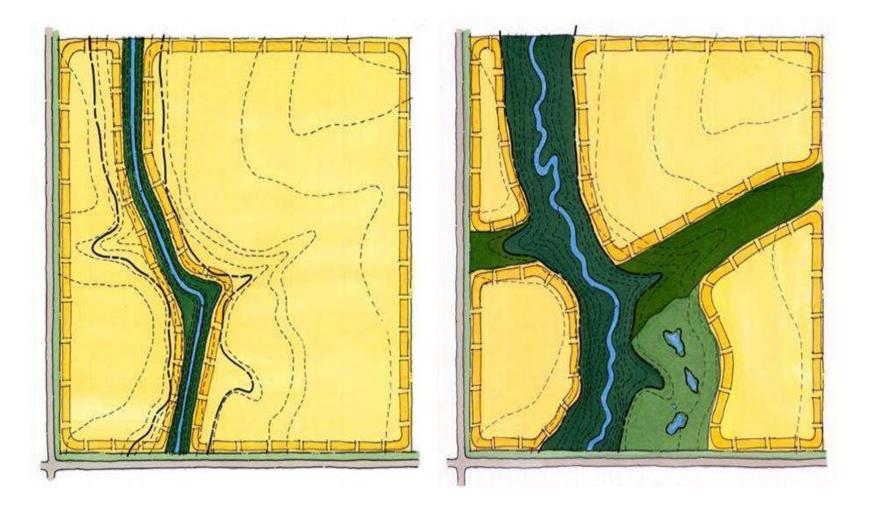


Conventional

Conservation Development

- •40-50% Permanent Open Space
- Quality Open Space
- Resource Protection
- Appropriate Development Intensity

Stream setback in a flexible development



balancedgrowth.ohio.gov





balancedgrowth.ohio.gov

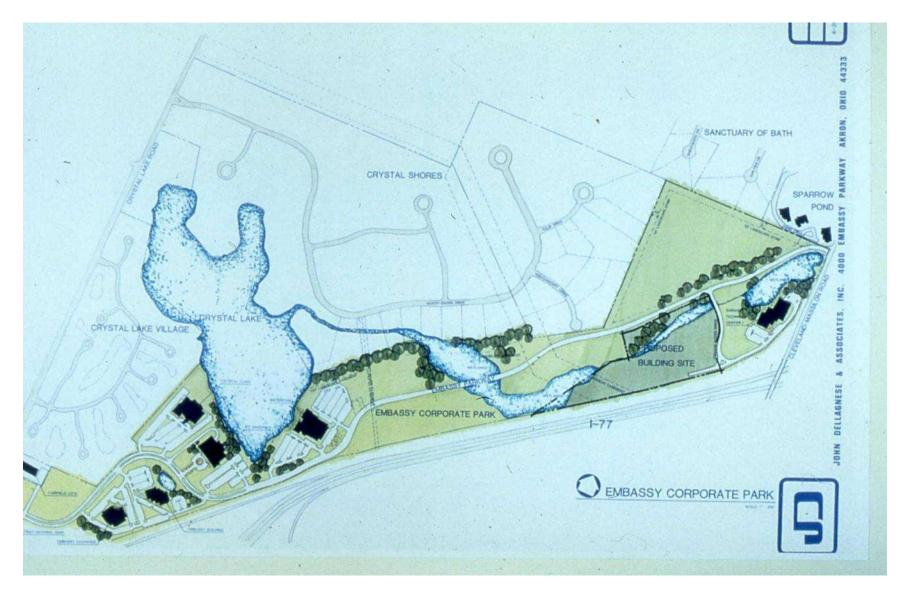


balancedgrowth.ohio.gov




balancedgrowth.ohio.gov

Ohio



balancedgrowth.ohio.gov

Ohio



balancedgrowth.ohio.gov

Ohio



balancedgrowth.ohio.gov



Natural Areas Management

 "...landowners can save between \$270 and \$640 per acre in annual mowing and maintenance costs when open lands are managed as a natural buffer area rather than turf."

(Center for Watershed Protection, 2000)



Ohio Natural Areas Management

- Allowing natural areas instead of horticultural lawns helps to reduce surface water flows, filter storm water, and enhance the community environment
- Controls are needed to ensure landscape quality
- Metroparks are excellent examples of applications with good design features



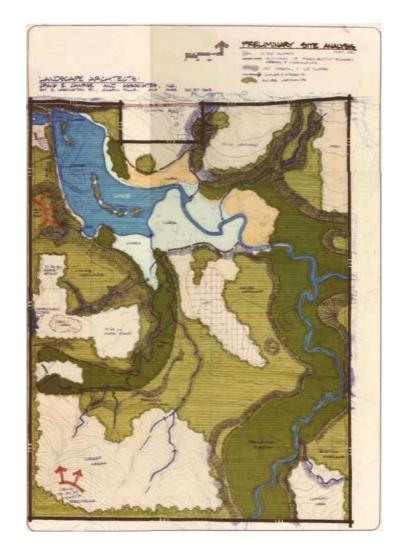
Ohio Tree and Woodland Protection

- "...Increasing tree canopy cover in U.S. cities to 40% [from 33.4%] would add \$100 billion to the \$400 billion in storm water retention benefits that trees currently provide nationwide." (Young, 2011)
- "Increasing tree cover 10% would result in savings of \$50 to \$90 per dwelling unit in annual heating and cooling costs.(McPherson, 1997)
- "Proximity to a forest preserve provides a [property value] price premium of up to 35%"(*Thorsnes, 2002*)



Ohio Tree and Woodland Protection

- Pre-Design: identify trees of value
- Design: Design to
 ensure tree success
- During construction: Avoid tree damage
- Post-construction: monitor
- Applies to street and development site trees



Ohio Best Land Use Practice: Steep Slope Protection

• "Providing public services and infrastructure to steep slope development may well exceed the tax revenue received from these properties." (Mountain Ridge and Steep Slope Advisory Committee, 2008)



Ohio Steep Slope Protection

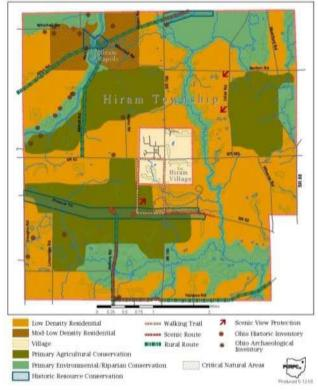
- Tie restrictions to engineering study done to evaluate hazards
- Expand stream setbac to accommodate adjacent steep slopes



Ohio Transfer of Development Rights: An Opportunity

 "TDRs have successfully harnessed market mechanisms...the twenty most successful TDR programs in the nation have preserved over 350,000 acres of land..." (Pruetz and Standridge, 2009)






balancedgrowth.ohio.gov

Ohio Transfer of Development Rights

 Decrease development intensity in sending zone, and increase in receiving zone



Ohio Balanced Growth

Ohio

Lake Erie Commission

Gail Hesse Executive Director Sandra Kosek-Sills Environmental Specialist www.lakeerie.ohio.gov 419.245.2514



Water Resources Council

Brian Hall Administrator

www.ohiodnr.com/owrc

Cleveland State University Maxine Goodman Levin College of Urban Affairs

Kirby Date, AICP Best Local Land Use Practices Program Manager 216.687.5477 k.date@csuohio.edu